Kurohama River Flood Hazard Map 9

This hazard map shows the presumed "Level of Flooding" and the location of "Safety Evacuation Shelters" in the event that Kurohama River floods from the expected maximum amount of rainfall. Nagasaki City's terrain makes it is easy for buildings to suffer damage during heavy local downpours. It is important to know beforehand which areas are risk areas and how to safely evacuate from them.



∼Dam Warning Station Siren∼

The dam warning station will blow a siren if there is a risk of rising river water due to dam releases. When the alarm sounds, immediately step away from the river and evacuate to a safe place.















Nagasaki City Wi-Fi

How to Get Online

You will have access for 60 minutes.

①Select "Nagasaki_City_Wi-Fi" on your smartphone. 2 Enter your e-mail address to access Wi-Fi.



Information will be made available here about life in Nagasaki in multiple languages.

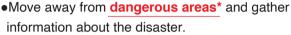
Nagasaki City International Affairs Division Facebook



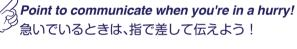
For detailed disaster prevention Information, scan the QR code! Nagasaki City Website Flood Hazard Map

If flooding happens, first take action to protect your life!





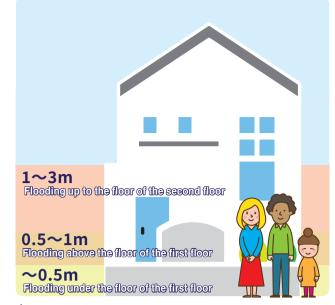
- *Dangerous Areas: Flood Risk Zone, Structural & Other Flood Damage Risk Zones
- •As soon as an evacuation announcement is made, evacuate to safe areas*.
- *Safe Areas: Safety Evacuation Shelters/Areas, buildings taller than two stories
- •Ask for help from any Japanese people around you.



Please help me. 助けてください。 I cannot speak Japanese. 日本語が話せません。

Please take me to a Safety Evacuation Shelter. 避難所に連れて行ってください。

Flood Risk Zone 是來の深色/依況 Level/Status of Flooding





土砂災害

Special Warning Area

Warning Area

*As of August 29, 2023

Legend 凡例

- Disaster Prevention Administrative Radio System 防災行政無線
- Dam Warning Station ダム警報局 Dam Observation Station ダム観測所
- Water Level Observation Station 水位観測所

Targeted rivers in flood risk areas 浸水想定区域の対象河川区間 Other rivers, ponds and marine areas その他の河川、湖沼、海域



Use a stick or an umbrella to check your footing when walking in water!



*This hazard map displays the location of "Safety Evacuation Shelters (buildings) and Areas (spaces)" to which you can go in the event of the most severe rainfall.



Scan this QR code to check if evacuation shelters are open or how congested they are. open or how congested they are.

Ajisai Call TEL:095-822-8888

*Zones at risk of flooding caused by the expected maximum amount of rainfall (about twice the amount of the 1982 Nagasaki Heavy Flooding, 1,108.8 mm of rain in 24 hours) are shown on the

Kurohama River

urohama-machi Water Level Observation Station

Kurohama Dam

Kurohama-machi Community Center

Safety Evacuation Shelter 避難所

Buildings at which you can temporarily stay if you cannot stay in your home

(Facilities that are colored in on the map are located in flood risk zones)

01) Kurohama-machi Community Center*1

*1:Although the Kurohama-machi Community Center is located in a flood risk zone a survey confirmed that the facility would not be flooded to floor level, and it serves as a designated safety evacuation shelter.



Safety Evacuation Area 避難場所

Places at which you can temporarily stay to escape from disasters.

Murohama Square

Output

Description

Output

D 黒浜広場

0

Kurohama Square

黒浜町公民館※1