# Konoura River Flood Hazard Map

This hazard map shows the presumed "Level of Flooding" and the location of "Safety Evacuation Shelters" in the event that Konoura River floods from the expected maximum amount of rainfall. Nagasaki City's terrain makes it is easy for buildings to suffer damage during heavy local downpours. It is important to know beforehand which areas are risk areas and how to safely evacuate from them.



#### 

The dam warning station will blow a siren if there is a risk of rising river water due to dam releases. When the alarm sounds, immediately step away from the river and evacuate to a safe place.





Sotome Sports Park









**How to Get Online** You will have access for 60 minutes.

①Select "Nagasaki\_City\_Wi-Fi" on your smartphone. 2 Enter your e-mail address to access Wi-Fi.



Information will be made available here about life in Nagasaki in multiple languages.

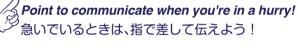
Nagasaki City International Affairs Division Facebook



For detailed disaster prevention Information, scan the QR code! Nagasaki City Website Flood Hazard Map

### If flooding happens, first take action to protect your life!

- Move away from dangerous areas\* and gather information about the disaster.
- \*Dangerous Areas: Flood Risk Zone, Structural & Other Flood Damage Risk Zones
- •As soon as an evacuation announcement is made, evacuate to safe areas\*.
- \*Safe Areas: Safety Evacuation Shelters/Areas, buildings taller than two stories
- •Ask for help from any Japanese people around you.




Please help me.

助けてください。

I cannot speak Japanese. 日本語が話せません。

Please take me to a Safety Evacuation Shelter. 避難所に連れて行ってください。

## 





土砂災害

Special Warning Area

Warning Area

\*As of August 29, 2023

#### Legend 凡例

- Disaster Prevention Administrative Radio System 防災行政無線
- Dam Warning Station ダム警報局
- **Dam Observation Station** ダム観測所 Regional Office 地域センター
- Police 警察空110
- Fire Department 消防☎119
- Water Level Observation Station 水位観測所
- 【 Targeted rivers in flood risk areas 漫水想定区域の対象河川区間 Other rivers, ponds and marine areas その他の河川、湖沼、海域



Safety Evacuation Shelter 避難所

Safety Evacuation Area 避難場所

Pormer Konoura Junior High School Sports Ground

03 Onakao 2nd Community Center Sports Ground

Sotome Regional Office Sotome Community Center

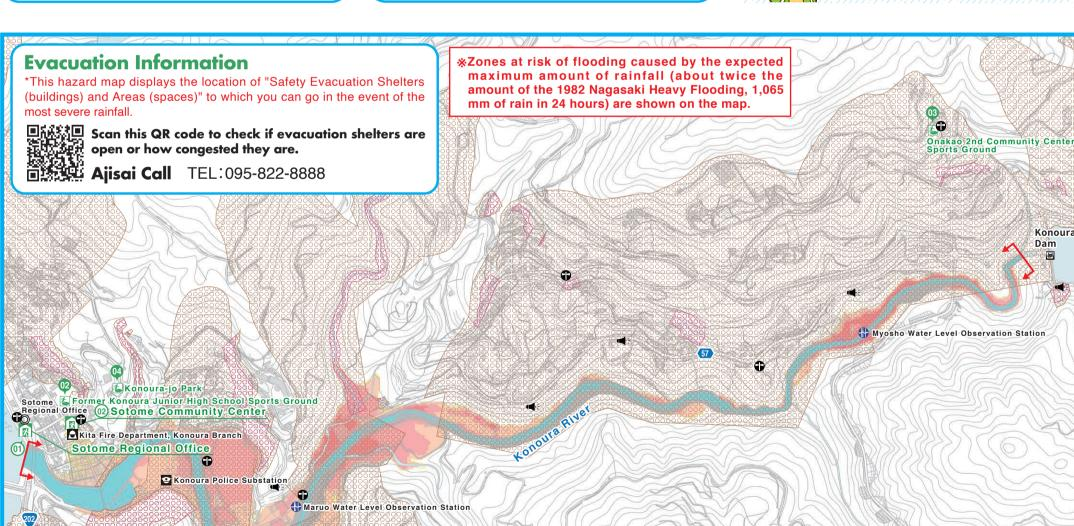
Sotome Sports Park

Monoura-jo Park

Buildings at which you can temporarily stay if you cannot stay in your home

Places at which you can temporarily stay to escape from disasters.

Use a stick or an umbrella to check your footing when walking in water!



外海地域センター

外海公民館

外海運動公園

旧神浦中学校グランド

大中尾2公民館前グランド